Towards Zero Accidents: Analysis of Advanced Technologies Enabling Safe Roads

Rishit Aggarwal Delhi Public School RK Puram aggrishit@gmail.com

Introduction

Road accidents are a significant global health issue, leading to approximately 1.3 million deaths each year. Road traffic injuries have become the leading cause of death among young people aged 15-29. Every year, approximately 50 million people suffer injuries in road accidents worldwide. The financial burden of road accidents is estimated at \$518 billion globally.

Research Gap:

- Limited availability of high-quality research papers analyzing the role of technology in reducing road accidents
- None specifically addressing the unique challenges of Indian roads

How this paper helps:

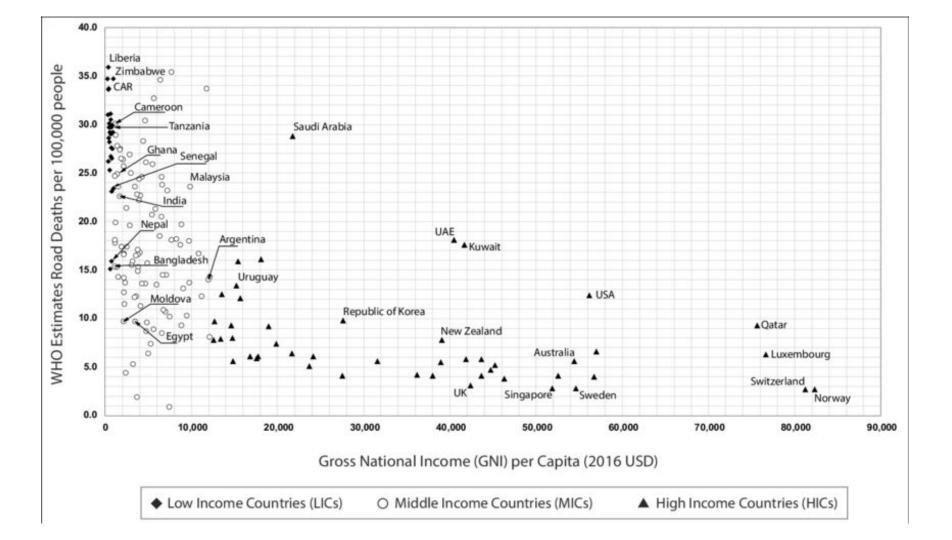
- Promote integration of ITS and ADAS technologies holds the potential to revolutionize road safety
- Advocate that investment, research, and public engagement are critical for reducing road fatalities
- Show how technology and effective policies can play a crucial role in reducing road fatalities

Causes of Road Accidents

- Human errors such as distracted driving, speeding, and driving under the influence of alcohol or drugs
- Poor road conditions such as potholes, sharp turns, and lack of proper signage increase the likelihood of accidents.
- Mechanical failures such as brake failure, tire blowouts, and engine malfunction can cause catastrophic accidents, especially at high speeds.

Study Insight - Deublein(2013):

The study aimed to develop a hierarchical model to analyze the causes of traffic accidents, focusing on multiple variables such as driver behavior, vehicle conditions, road infrastructure, and environmental circumstances. It was conducted on the Austrian road network to predict the number of injury accidents and the severity of injuries. It showed that implementing preventive measures such as better road maintenance and vehicle inspection laws could reduce accident rates by up to 40% in high-risk areas. The study also introduced risk mapping to identify accident hotspots, recommending focused investments in infrastructure improvements in these areas..



Intelligent Transport Systems (ITS)

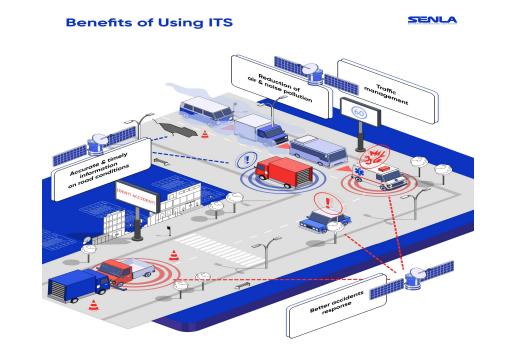
ITS refers to the integration of information and communication technologies into transportation systems to improve traffic management, road safety, and reduce congestion.

Key Components:

- Traffic Management Systems
- Vehicle-to-Vehicle and Vehicle-to-Infrastructure Communication
- Real-Time Data Analytics

Study Insight – Chavhan (2020):

This study explored the implementation of IoT-based Intelligent Transport Systems in metropolitan areas to reduce traffic congestion, improve public transportation, and enhance road safety



Advanced Driver Assistance System(ADAS)

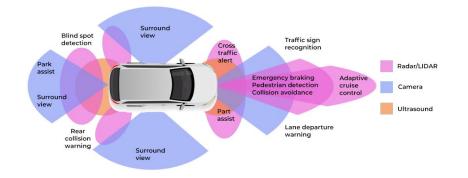
ADAS utilize various technologies such as cameras, sensors, radar, and AI to monitor a vehicle's surroundings and provide real-time alerts or even autonomous interventions to prevent accidents.

Key ADAS Features:

- Lane-Keeping Assist
- Blind Spot Detection
- Forward Collision Warning
- Automatic Emergency Braking
- Adaptive Cruise Control

Study Insight – Matsubara (2012):

The study evaluated the performance of a Blind Spot Visualization System, which uses video cameras to monitor blind spots and provide drivers with real-time visual feedback.



Al and Smart Cameras on Road

Al has revolutionized traffic management systems, enabling smart cameras to monitor road conditions, traffic flow, and detect violations or accidents in real-time. These systems use machine learning algorithms to analyze patterns, detect anomalies, and make predictive decisions that enhance road safety.

Key Applications of AI-Powered Traffic Cameras:

- Traffic Flow Analysis: AI can track vehicle speeds, detect traffic jams, and anticipate congestion
- Accident Detection and Response: Al-driven cameras can detect collisions or accidents in real-time and automatically notify emergency services
- Violation Detection and Enforcement: Smart cameras equipped with AI can identify traffic violations enabling automated issuance of fines



GPS Applications

GPS systems offer real-time traffic data for dynamic rerouting, reducing congestion, fuel consumption, and travel time. Geo-fencing enables virtual perimeters around areas like school zones or construction sites, with automatic speed alerts for drivers exceeding limits. Advanced GPS can detect crashes and notify emergency services automatically.

Study Insight – Xiaojing (2002):

This study examined GPS's role in traffic assessment, showing how its integration into traffic management improves incident response, reduces congestion, and enhances emergency services. Identifying high-risk zones enabled targeted safety measures, leading to fewer accidents and quicker infrastructure improvements.

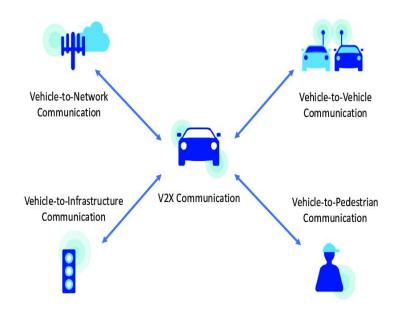


National Road Safety Information Systems

A centralized real-time system like NRSIS is vital for targeting interventions by focusing on accident-prone areas and analyzing risky driver behaviors, aiding accident prevention. Improved driver education on defensive driving, avoiding distractions, and seat belt use is crucial to reducing human error, a major accident cause.

Study Insight – Żukowska (2015):

A study in Poland developed a Road Safety Information System to collect and analyze accident data, identify trends, and forecast risks. Over five years, RSIS led to a 16% reduction in accidents, particularly in high-risk zones, demonstrating the system's effectiveness in guiding data-driven policy decisions to enhance road safety interventions.



Implications

- Enhanced Safety through Technology: The study demonstrates that integrating AI, ADAS, ITS, and real-time data analysis significantly reduces accidents by mitigating human error, improving traffic management, and enabling safer driving behaviors.
- Data-Driven Policy Making: The implementation of a National Road Safety Information System (NRSIS) provides essential data for policymakers to make informed decisions, focusing on accident-prone areas and effective safety interventions.
- Global Relevance: The application of these technologies aligns with global Sustainable Development Goals (SDG 3.6 and 11.2), offering a model that can be adapted across nations, particularly in regions with high traffic fatalities.
- Potential for Future Expansion: As technologies such as autonomous vehicles and IoT evolve, the future of road safety will see further enhancements in real-time traffic management, emergency response, and vehicle-to-vehicle communication systems.

Limitations

- Technological Accessibility: High implementation costs and infrastructure requirements may limit the adoption of these technologies in low- and middle-income countries where road fatalities are highest.
- Human Factor and Adaptation: While technology improves safety, human adaptation to these systems (e.g., reliance on ADAS) may introduce new risks if drivers are not adequately trained or aware of the limitations of these technologies.
- Policy and Legal Frameworks: Effective implementation requires strong regulatory frameworks and enforcement, which may be challenging in countries with weak road safety governance.
- Data Privacy Concerns: The extensive use of AI and GPS-based systems raises concerns about data privacy and surveillance, requiring robust frameworks to ensure responsible data use.

Conclusion

- AI, GPS, ADAS, and ITS technologies enhance road safety by reducing human error, improving vehicle safety, and enabling real-time monitoring.
- AI-powered cameras and ITS systems improve traffic management by analyzing patterns, detecting accidents, and reducing congestion.
- ADAS prevents accidents by monitoring driver behavior, detecting hazards, and assisting with vehicle control.
- GPS and AI systems provide real-time updates on road conditions, accident-prone zones, and alternative routes, improving both safety and emergency response.
- Implementing a National Road Safety Information System (NRSIS) and tech-enabled enforcement will strengthen policy execution.
- Future advancements in autonomous vehicles, IoT, and smart infrastructure will contribute to achieving zero road accidents.

References

1. M. Abdo and Y. Al-Ibrahim, "Assessment of Traffic Safety and Awareness Among Drivers in Kuwait," *Semantic Scholar*. [Online]. Available: https://www.semanticscholar.org/paper/Assessment-of-Traffic-Safety-and-Awareness-Among-in-Abdo-Al-Ibrahim/64aea5c3ca8a322a3ce1955dd0fc4ad 3cc474888. [Accessed: Sept. 14, 2024].

2. V. M. Tom, "Road Traffic Accidents in India: Issues and Solutions," *NPTEL*, IIT Bombay. [Online]. Available:

https://www.civil.iitb.ac.in/~vmtom/nptel/582_Accident/web/web.html. [Accessed: Sept. 14, 2024].

3. "Advantages of Traffic Surveillance Cameras Systems," *Prama India*. [Online]. Available:

https://www.pramaindia.in/advantages-of-traffic-surveillance-cameras-systems/. [Accessed: Sept. 14, 2024].

4. A. S. Almazrouee et al., "Implementation of AI-Based Traffic Monitoring Systems for Road Safety," in *Proc. of 2020 IEEE Int. Conf. on Vehicular Electronics and Safety (ICVES)*, pp. 1-7, 2020. [Online]. Available: https://ieeexplore.ieee.org/document/9149085. [Accessed: Sept. 14, 2024].

5. "What is ADAS? Everything You Need to Know," *Spiceworks*, 2024. [Online]. Available: https://www.spiceworks.com/tech/iot/articles/what-is-adas/. [Accessed: Sept. 14, 2024].

6. S. Chavhan and R. Gupta, "IoT-Based Context-Aware Intelligent Public Transport System," *Semantic Scholar*. [Online]. Available: https://www.semanticscholar.org/paper/IoT-Based-Context-Aware-Intelligent-Public-System-a-Chavhan-Gupta/9c054e7bca55ae8c3e10b2ef59b021473b 1a03b3. [Accessed: Sept. 14, 2024].

7. F. Bie and M. Zhao, "Smart Surveillance Systems for Intelligent Transportation," *Infrastructures*, vol. 6, no. 36, pp. 1-15, 2021. doi: https://doi.org/10.3390/infrastructures6030036.

8. "Roadway Safety Professional Capacity Building (RSPCB)," *Federal Highway Administration (FHWA)*, 2023. [Online]. Available: https://rspcb.safety.fhwa.dot.gov/. [Accessed: Sept. 14, 2024].

9. S. Mitra, "An Analysis of Road Safety Interventions and Accident Rates in India," *Accident Analysis & Prevention*, vol. 50, no. 6, pp. 1258-1265, 2012. doi: https://doi.org/10.1016/j.aap.2012.11.019.

10. SWOV, "Road Safety in India: Strategic Analysis," *SWOV Institute for Road Safety Research*, 2006. [Online]. Available:

https://swov.nl/system/files/publication-downloads/r-2006-06.pdf. [Accessed: Sept. 14, 2024].

11. J. Wu et al., "Intelligent Transportation Systems: Enhancing Traffic Safety," in *Proc. of 2012 IEEE Intelligent Vehicles Symposium (IVS)*, pp. 1-6, 2012. [Online]. Available: https://ieeexplore.ieee.org/document/6318516. [Accessed: Sept. 14, 2024].